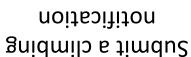
ouline climbing intentions either in writing or Submit notification of your mountain






notification









July 3, 200

Meakandake ver.

A Guide to **Climbing Volcano**

- Kushiro Local Meteorological Observatory, JMA²
- Abashiri Local Meteorological Observatory, JMA
- Sapporo Regional Headquarters, JMA
- Kushiro City, Hokkaido
- Ashoro Town, Hokkaido

※ Japan Meteorological Agency (JMA)



Keep away from hazardous areas




Volcanic gases can be deadly, and tend to accumulate in valleys and low-lying areas. Do not enter restricted zones.

Wear a climbing helmet



There is always a risk of unforeseen eruptions. Wear a climbing helmet in case of eruptions or rock falls.

If an eruption occurs



Evacuate immediately and seek shelter in a safe place. Wear a helmet and quickly cover your mouth with a mask or towel.

Download the multilingual app



A free phone app overseen by the Japan Tourism Agency is provided in multiple languages.

ᢔᠲᠣᢧᢙᠵᡲ

In case of accidents and emergencies - Police Tel. 110 - Ambulances/ Fire Service

·səijiledisinum

Check the volcanic alert level for Mountaineers Volcanic Intormatic

vivity Potential for increased activity Lv.2 Restriction on proximity to the crater Restriction on proximity to the volcano

τν.4 Εvacuation of the eldery, etc.

separate se

information provided by

Pay attention to

LV.5 Evacuation Alert Level

lecol mort noitemrothi eere

keep an eye on restricted-

9H AMU

Tel. 119 General tourist information

- JNTO Japan Visitor Hotline Tel. 050-3816-2787 From overseas: +81-50-3816-2787

Cover Photo : Provided in cooperation with the Hokkaido Regional Development Bureau

Plan flexibly



Change or cancel plans in the event of bad weather.





Check the latest weather forecast



Check the forecast before setting out.

Protect yourself from wind , rain and cold



Wind, rain and cold can combine to cause potentially fatal hypothermia. Take a waterproof coat and warm clothing even in summer.

Take frequent breaks



Fatigue can creep up on climbers unnoticed. Take frequent breaks and be sure to eat and drink regularly.

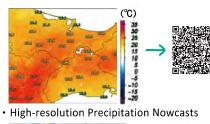
Always keep an eye on the weather



Weather in mountainous areas is highly changeable. If unfavorable conditions appear imminent, descend or evacuate to a safe place immediately.

Useful weather information for climbers

• Weather Analysis Map (Temperature etc.)





In snowy conditions, beware of avalanches, slips and accidents



In snowy conditions, physical strength, appropriate equipment and planning are paramount. This is not a time for inexperienced climbers.

How To Make a Pocketable Pamphlet

- Print a pamphlet. Borderless and duplex short edge binding is recommended.
- Always front-cover-side up
- ① Fold in half along the dash-dotted line (Mountain fold)
- ② Fold in half (Mountain fold)
- ③ Fold in half and done it!

